## **Messages in chronological order** (times are shown in GMT -07:00)



7/14/2021, 2:58 PM

It's like deja vu all over again.

3:07 PM

Alert Wildfire team has set up weather readings (test mode) for the Flea Mountain, Concow, and Jarbo Gap.

3:07 PM

3:09 PM

AMSImage sent: imagecameras.




Image: 0-wus-d2-825676bace98898ef04d93d5abc81ae3.png (1 MB)

Thanks

3:09 PM

What's the acreage as we know it?

1200 acres

1100 last report.

3:09 PM

3:09 PM

latest report from air attack - approx 1100 - CalFire continues to report 1200 on the site

3:11 PM
The TTX is now closed, except for a breakout with third parties that is being staffed by another

The TTX is now closed, except for a breakout with third parties that is being staffed by another team. Thanks to EP&R for your flexibility!

When can we have geofence need and associated note in livesafe made and used for our coworkers? ETA?

3:21 PM

Geofence may be owned by Corporate Security, however I am working on that as we speak. Looking to have completed by COB today.

3:22 PM

GIS stated earlier today that they do not provide a zip code analysis when there is just an evacuation warning. If EVBG is required, GIS will have to provide the HR Branch Director with impacted area zip codes to conduct impacted personnel analysis to shape targeted emergency messaging.

3:22 PM

Maybe we just use the evacuation area?

3:22 PM

https://buttecountygis.maps.arcgis.com/apps/webappviewer/index.html?id=9c92e0a2d2e0415fa52 48d70cd644a82

3:22 PM

I will call you at the conclusion of this call.

3:25 PM

AMSImage sent: imagelooks like two at most 3 zipcodes

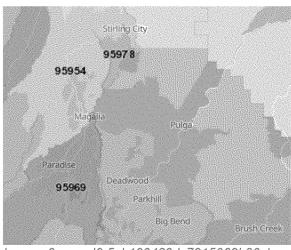


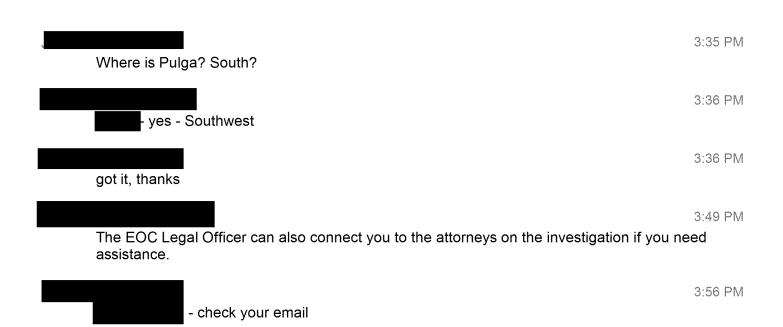
Image: 0-wus-d6-5cb199439dc7215062b30cbeed977473.png (89 KB)

3:28 PM

Thanks I am tracking...Got the same ones

3:32 PM

Have to drop off.



All ICS Forms including 214 https://pge.sharepoint.com/:f:/s/EOCResources/EmUXVzV1m0RKkjGBl5v9S14Blal346h8gQ2mSvBDW8f8HQ?e=RVudD5

3:56 PM