| From: Sent: To: Subject: | Wednesday, July 14, 2021 5:33 PM FW: Report #1 (Initial) - Dixie, Oroville, Butte County |
|-----------------------------------|---|
| Importance: | High |
| Hi | |

Please let me know what updates you have for the summary. I updated based on the info in Teams throughout the day.

Can you confirm the acreage/containment and outages?

From: HAWC <HAWC@pge.com> Sent: Wednesday, July 14, 2021 10:18 AM To: HAWC <HAWC@pge.com> Subject: Report #1 (Initial) - Dixie, Oroville, Butte County





Incident Report Number: 1 (Initial) Date: 07/14/21 Time: 1017 Incident Type: Vegetation Incident Name: Dixie Lead Agency: USDA Forest Service/CAPNF - Plumas National Forest / CAL FIRE

Incident Location: HWY 70 <u>39.874,-121.378</u> City/Community: Oroville County: Butte PG&E Division: North Valley PSS Assigned:

FIA: 248

1

Tier: Tier 3 Acreage: 1,200 Containment %: 0 Outages: Yes Max Customers Impacted: 4 Current Customers Impacted: 3

Current Summary:

The Dixie Fire is approximately <mark>1,200 acres, 0%</mark> contained and burning in steep and inaccessible terrain north of Highway underneath PG&E's Distribution and Transmission line assets. The fire is burning in North and West underneath the CAF KV. The fire is spotting over the U Line Rd to the North. The fire continues to burn away from the community of Concow. downslope winds that may occur this evening.

SIPT resources (E-211 and 213) pre-treated approximately 30 structures along Highway 70 on the BUCKS CREEK 1101 circuit. In downslope winds SIPT began pre-treating assets on the BIG BEND 1101 circuit this afternoon.

PSS will continue to provide remote support for PSS for reporting purposes as there is little to no commute the Feather River Canyon.

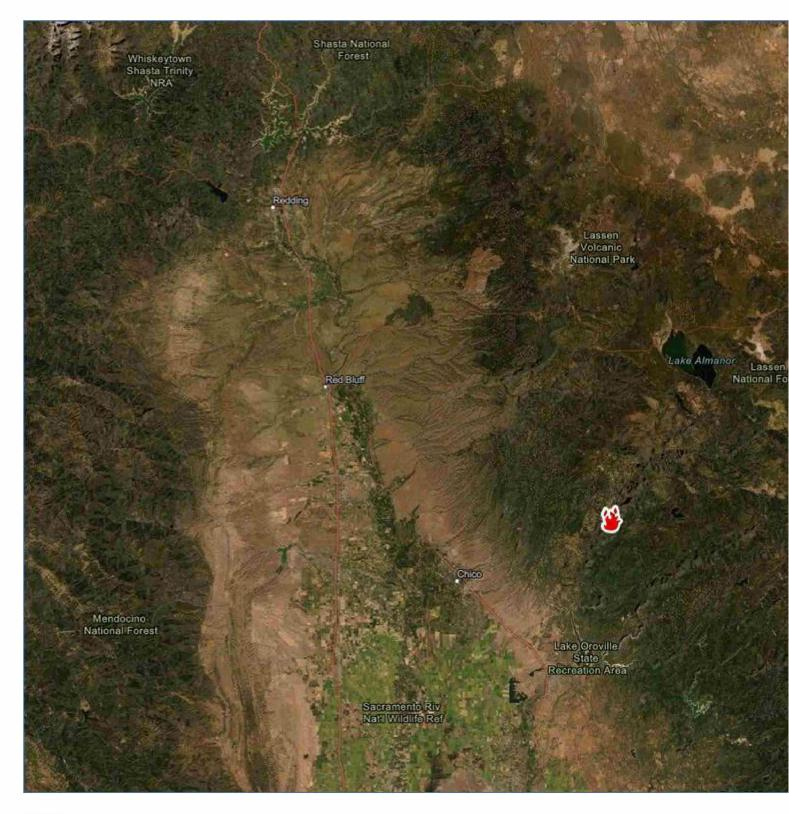
Smoke visible on multiple wildfire cameras.

Assets Potentially at Risk:

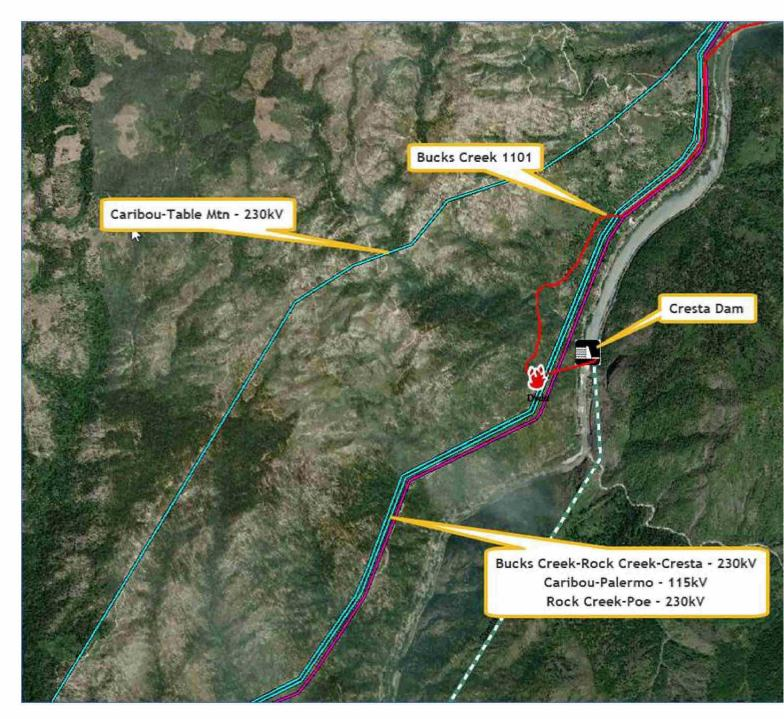
- Distribution: Bucks Creek 1101
- Transmission: Bucks Creek-Rock Creek-Cresta 230kV, Caribou-Palermo 115kV, Rock Creek-Poe 230kV, Carib
- Gas T and D Line: None at this Time
- Telecom: None at this Time
- Hydro: Cresta Dam
- Others: None at this Time

WSOC Hotline #

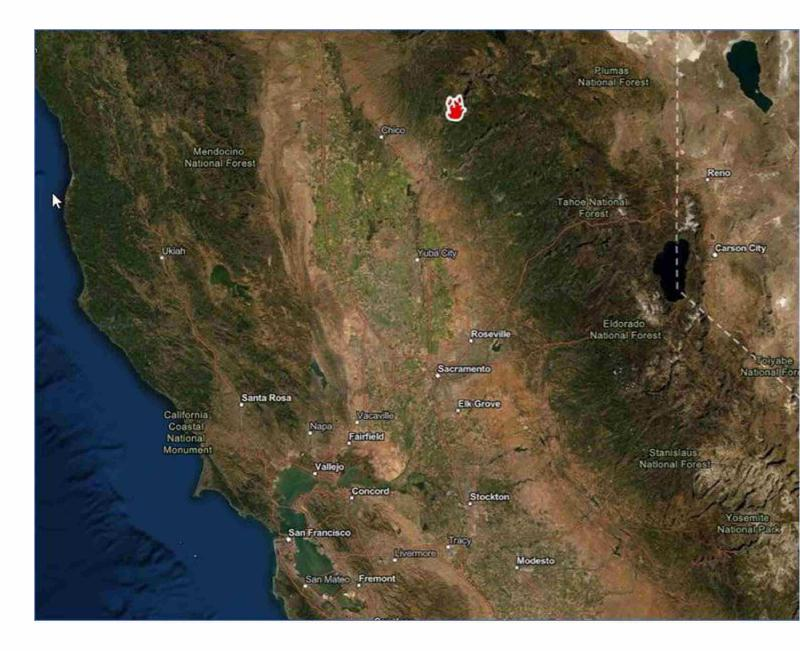
Overview:



Detail:



Orientation:



Hazard Awareness & Warning Center (HAWC)

To Subscribe to HAWC Incident Reports, please submit request to HAWC@pge.com

Some of the measures included in this document, email, presentation, or study are contemplated as additional precautionary mea reduce the risk of wildfires.