From:
To:

Sent: 7/14/2021 9:11:27 AM

Subject: FW: Dixie Fire - Preliminary Summary (Update)

Privileged and Confidential

Redacted for Privilege

From:

Sent: Wednesday, July 14, 2021 7:03 AM

To:

CC:

Subject: Dixie Fire - Preliminary Summary (Update)

This report is confidential and preliminary. It is for internal use only. It is based on available information as of the date of this communication, and the data is subject to change.

Preliminary Summary Information as of 0630 7/14: Dixie Fire in Oroville, Butte County, North Valley. Tier 3

Unfortunately CAL FIRE did not get good containment on the 2 acre fire, which was surrounded by retardant and practically stopped yesterday evening. About 2230 last night the fire spread outside of the "containment" lines and ran upslope.

HAWK entry at 0621 7/14: Per PSS, Dixie Fire is now estimated at 100+ acres burning both moderately upslope and downcanyon towards Canyon Creek Road and our T-line assets. Electric T and D teams are engaged. SIPT looking at pre-treatment opportunities near the heel of the fire on the Bucks Creek 1101 Circuit.

HAWK entry at 1848 7/13: Per Twitter information, 1-to-2-acre vegetation fire surrounded by retardant drops and a road. Fire is burning in steep terrain with heavy timber.

Per ILIS Report: Tman found FUCO blown at 1640. Tman reported tree into line with a grass fire. DO notified internal EIR hotline at approximately 2250.

Assets in area: Rock Creek-Poe 230 KV line, Bucks Creek-Rock Creek-Cresta 230 KV, Caribous-Palermo 115 KV, Bucks Creek 1101 in the area along with the Cresta Dam.

Ell has been notified and gathering intel.

First IRWIN Time	1715 7/13	First SM Last Gasp Time	 None. "No AMI" noted for 3
			customers.
			Per ILIS, Outage Times:
			2 customers at 16:40
			 1 additional customer at 20:30

First GOES Satellite Time	2226 7/13	First SM Partial Voltage Time	None
OIS Outage #	1403761	Distribution SCADA Relay and Alarm Times	None
Max and current customer impacts	3	Transmission SCADA Relay and Alarm Times	None
Acre Size and Containment	100+ acres	Tier	3

0% Containment

• View as of 0300 7/14

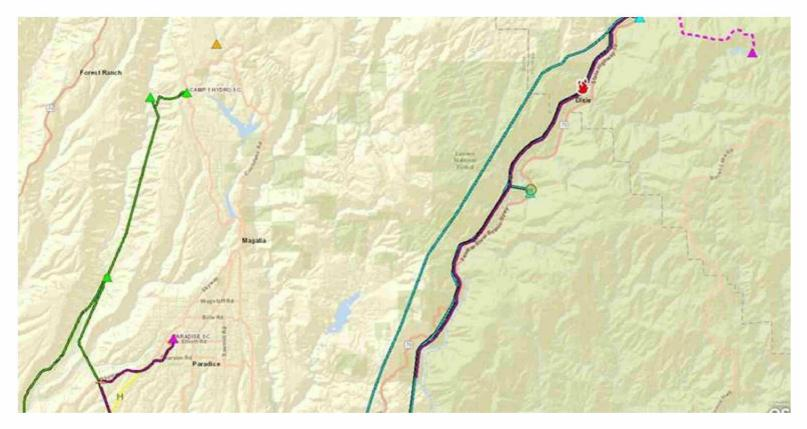


Maps

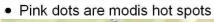
Purple Line: Rock Creek Poe 230 KV

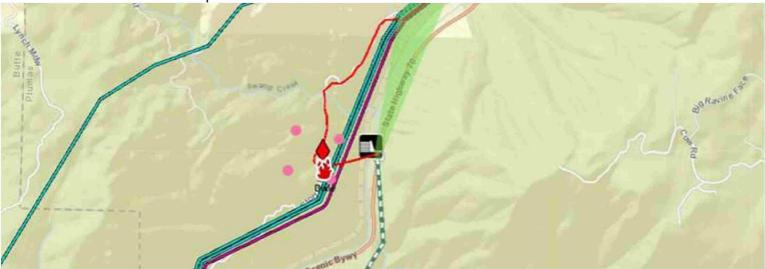
• Purple Line: Bucks Creek-Rock Creek-Cresta 230 KV

Purple Line: Caribou-Palermo 115 KV
Green Line: Caribou-Table Mtn 230 KV



• Red line: Bucks Creek 1101





Customer SmartMeter Network Status



ILIS

Paradise

21-0089207					
Outages Circuit	102211101. BUCKS CREEK-1101	District	Paradise		
Туре	Unplanned	Customer Minutes	Sus 460 Mom 0 Adi Sus 460 CAIDI 153		
Customers	Chipianica	Weather	Clear 32-90F		
Active	YES	1,1111111111111111111111111111111111111	Line to Line		
Interval	Sustained	Fault Type	No No		
	17733	Action Required	OH		
EquipID	Fuse	Construction Type OIS Outage#	1403761		
Equipment Type Equipment Condition	Conductor Overhead Normal		1403701		
Crew Notified Time	Conductor, Overnead, Normal	Targets Supervisor Notified			
Equipment Address	CRESTA DAM TAP W/O SW 17183	Fire Mitigation	No		
Fault Location	1ST SPAN LD SIDE OF FUCO 17733	rite miugation	140		
Previous Switching	131 SPAN LD SIDE OF POCO 11133				
Details	VEG FIRE IN AREA				
Action Description	VEGTINE INVANCA				
Cause	Vegetation, Tree - fell into line	No Access Reason			
Distribution Wire Down	No	Wire Down Energized	No		
Multi Damage Location	No.	# of Operations	140		
Counter Read	100	Created By			
Outage Level	Distribution Circuit	Last Updated By			
Responsible Organization	Distribution	Fault Location Info			
GPS MA Data		Latitude & Longitude			
FNL	07/13/21 16:40	Reviewed By	Not Required		
End Date		Reviewed By Date	WANTED TO BE LODGE		
Actions		4/75/			
Date Description		Customers Restored Customers Mi	inutes Customer ut Minutes		
	FOUND FUCO 17733 #1 AND #2 BLOWN OPENED AGGED MOL -TREE IN THE LINE - GRASS FIRE- CALLED ED OF FUSES BLOWN AT 2250		oc pantores		
07/13/21 20:30 SWITCH 941 OPEN SWITCH FOR FIRE	& TMOL, PER TMAN CAL FIRE REQUEST TO OPEN	-1 3 23	0 460		

This report is confidential and preliminary. It is for internal use only. It is based on available information as of the date of this communication, and the data is subject to change.

Director, Wildfire Safety Operations

Some of the measures included in this email are contemplated as additional precautionary measures intended to further reduce the risk of wildfires.