From:

To:

BCC:

7/14/2021 7:03:01 AM Sent:

Dixie Fire - Preliminary Summary (Update) Subject:

This report is confidential and preliminary. It is for internal use only. It is based on available information as of the date of this communication, and the data is subject to change.

Preliminary Summary Information as of 0630 7/14: Dixie Fire in Oroville, Butte County, North Valley. Tier 3

Unfortunately CAL FIRE did not get good containment on the 2 acre fire, which was surrounded by retardant and practically stopped yesterday evening. About 2230 last night the fire spread outside of the "containment" lines and ran upslope.

HAWK entry at 0621 7/14: Per PSS, Dixie Fire is now estimated at 100+ acres burning both moderately upslope and downcanyon towards Canyon Creek Road and our T-line assets. Electric T and D teams are engaged. SIPT looking at pre-treatment opportunities near the heel of the fire on the Bucks Creek 1101 Circuit.

HAWK entry at 1848 7/13: Per Twitter information, 1-to-2-acre vegetation fire surrounded by retardant drops and a road. Fire is burning in steep terrain with heavy timber.

Per ILIS Report: Tman found FUCO blown at 1640. Tman reported tree into line with a grass fire. DO notified internal EIR hotline at approximately 2250.

Assets in area: Rock Creek-Poe 230 KV line, Bucks Creek-Rock Creek-Cresta 230 KV, Caribous-Palermo 115 KV, Bucks Creek 1101 in the area along with the Cresta Dam.

Ell has been notified and gathering intel.

First IRWIN Time 1715 7/13 None. "No AMI" noted for 3 First SM Last Gasp Time customers.

Per ILIS, Outage Times:

o 2 customers at 16:40

1 additional customer at 20:30

First GOES Satellite Time 2226 7/13 First SM Partial Voltage Time None

OIS Outage # 1403761 Distribution SCADA Relay and None

Alarm Times

Max and current customer impacts

Transmission SCADA Relay and Alarm Times

and Alaim time

Tier 3

None

Acre Size and Containment

100+ acres 0% Containment

3

View as of 0300 7/14

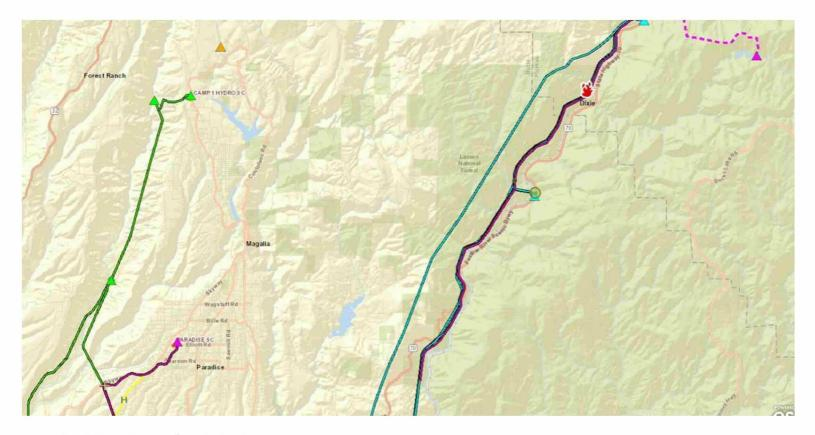


Maps

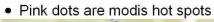
• Purple Line: Rock Creek Poe 230 KV

• Purple Line: Bucks Creek-Rock Creek-Cresta 230 KV

Purple Line: Caribou-Palermo 115 KV
Green Line: Caribou-Table Mtn 230 KV

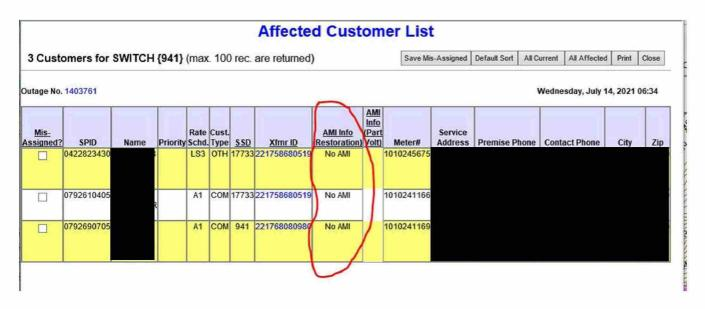


• Red line: Bucks Creek 1101





Customer SmartMeter Network Status



ILIS

Paradise

21-0089207			
Dutages			
Circuit	102211101, BUCKS CREEK-1101	District	Paradise
Туре	Unplanned	Customer Minutes	Sus 460 Mom 0 Adj Sus 460 CAIDI 153
Customers		Weather	Clear;32-90F
Active	YES	Fault Type	Line to Line
Interval	Sustained	Action Required	No
EquipID	17733	Construction Type	OH
Equipment Type	Fuse	OIS Outage#	1403761
Equipment Condition	Conductor, Overhead, Normal	Targets	
Crew Notified Time		Supervisor Notified	
Equipment Address	CRESTA DAM TAP W/O SW 17183	Fire Mitigation	No
Fault Location	1ST SPAN LD SIDE OF FUCO 17733		
Previous Switching			
Details	VEG FIRE IN AREA		
Action Description			
Cause	Vegetation, Tree - fell into line	No Access Reason	
Distribution Wire Down	No	Wire Down Energized	No
Multi Damage Location	No	# of Operations	
Counter Read		Created By	
Outage Level	Distribution Circuit	Last Updated By	
Responsible Organization	Distribution	Fault Location Info	
GPS MA Data		Latitude & Longitude	
FNL	07/13/21 16:40	Reviewed By	Not Required
End Date		Reviewed By Date	
Actions			
Date Description		Customers Restored Out Ou	nutes Customer ut Minutes
	FOUND FUCO 17733 #1 AND #2 BLOWN OPENED AGGED MOL-TREE IN THE LINE - GRASS FIRE- CALLED ED OF FUSES BLOWN AT 2250		**
07/13/21 20:30 SWITCH 941 OPEN SWITCH FOR FIRE	& T/MOL, PER TMAN IN THE AREA	-1 3 230	460

This report is confidential and preliminary. It is for internal use only. It is based on available information as of the date of this communication, and the data is subject to change.

Director, Wildfire Safety Operations

Some of the measures included in this email are contemplated as additional precautionary measures intended to further reduce the risk of wildfires.