

PGE-DIXIE-NDCAL-000018290

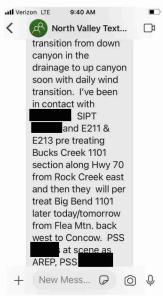
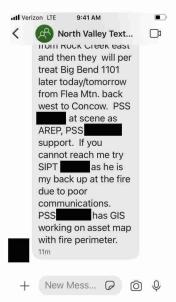


Image: Screenshot 2021-07-14 at 9.40.46 AM.jpeg (130 KB)

Screenshot 2021-07-14 at 9.41.20 AM.jpeg



#

Image: Screenshot 2021-07-14 at 9.41.20 AM.jpeg (138 KB)

Did they shut off transmission in canyon. Power went out

11:08 AM

Lost 230

11:09 AM

Forest service request

My getac has great timing. It's doing a reboot.

11:10 AM

9:41 AM



Screenshot 2021-07-14 at 11.10.16 AM.jpeg

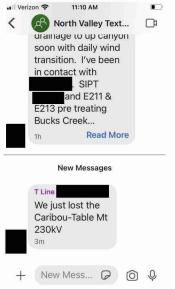


Image: Screenshot 2021-07-14 at 11.10.16 AM.jpeg (103 KB)

12:25 PM

64798354412__47A9276A-1312-4BD9-82F4-AD2E341BB0FF.heic

Attachment: 64798354412 47A9276A-1312-4BD9-82F4-AD2E341BB0FF.heic (608 KB)



2:03 PM

Screenshot 2021-07-14 at 2.02.58 PM.jpeg

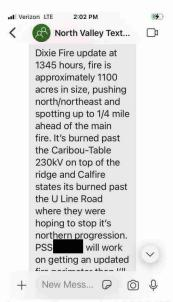


Image: Screenshot 2021-07-14 at 2.02.58 PM.jpeg (150 KB)

Screenshot 2021-07-14 at 2.04.06 PM.jpeg

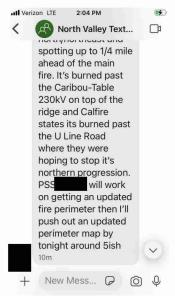


Image: Screenshot 2021-07-14 at 2.04.06 PM.jpeg (147 KB)

2:07 PM

Where is u line rd? Anybody know?

2:31 PM

On the canyon rim, above Rock Creek between Flea Mtn and Stirling City.