
From: To: CC: Sent: 5/13/2021 3:15:36 PM Subject: RE: CUPA and Highway 70 Undergrounding I'm working on getting the cross section made with approximate elevations from the base map's elevation gradients. I can probably have it to you by the end of today if not sooner. Thank you for your time, Sent: Thursday, May 13, 2021 3:13 PM To: Subject: RE: CUPA and Highway 70 Undergrounding Are you able to make the revision requested below? Please advise, From Sent: Thursday, May 13, 2021 2:44 PM To: Subject: RE: CUPA and Highway 70 Undergrounding Yes, I agree with you. Great catch!



Thank you,

From: Sent: Thursday, May 13, 2021 2:30 PM

To: Cc: Subject: FW: CUPA and Highway 70 Undergrounding
Hì
Would you mind taking a cursory look at the attached DSDD plan? I'm thinking that Caltrans may want a profile that shows a simple cross-section of the road, the two poles, and the existing retaining wall?



Please advise to all on this email,

From: Sent: Thursday, May 13	3, 2021 12:53 PM		
To:			
Cc:			

Subject: RE: CUPA and Highway 70 Undergrounding

Hi

The Cal Trans right of way and distances from the ROW to the proposed poles have been added to the attached base map. Please find attached my current high-level version of the base map drawing as it pertains to my section of the Bucks Creek hardening project, as well as the construction drawing as the design currently stands (we are still working to get an accurate design for the steel pole at Location 2). Please let me know if you have any questions or if there is anything else you need.

Thank you for your time,

From:			

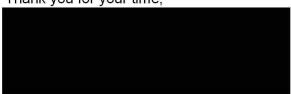
Sent: Thursday, May 13, 2021 8:03 AM
To:
Co:

Subject: RE: CUPA and Highway 70 Undergrounding

Good Morning

Please find attached my current high-level version of the base map drawing as it pertains to my section of the Bucks Creek hardening project, as well as the construction drawing as the design currently stands (we are still working to get an accurate design for the steel pole at Location 2). Please let me know if you have any questions or if there is anything else you need.

Thank you for your time,



From:

Sent: Monday, May 10, 2021 2:57 PM

To: Cc: Eug


Subject: FW: CUPA and Highway 70 Undergrounding

EEI Team,

You each have a respective phase of the three phases of the Bucks Creek O8W projects. That said, I believe will need your deliverables to be consistent and timely in order to fully enter into the 'CUPA' process being discussed below. So, as discussed during the 'base map hand off meeting', I would like to get 30% drawing from all three of you over the next couple weeks so we can use those to hold a details 'job-walk' for the placement of all the boxes along the Hwy.

Please advise to all on this email when you forecast having these high-level 30% drawings?

Respectfully,



From:

Sent: Thursday, May 6, 2021 6:02 PM

To:

Cc:

Subject: RE: CUPA and Highway 70 Undergrounding

Hey

Thanks for the info. I'm going to work with (cc'd) to gather some more information on what this 'CUPA' process entails. From what I've gathered, we haven't done many of these systemwide and the last one that was done nearby by in Butte Co on Hwy 70 took over a year to complete. That being said, I think it is going to be beneficial for us to get a better handle on what this process entails and start working on it as soon as possible. We're going to need design plans in order to finalize, so I think we can start now and provide conceptual drawings to get the ball rolling with Caltrans. Then we'll use our final design plans to close it out.

and I will do some research and get back to you when we have more information and a clear understanding of next steps.

Thank you,

Cc:



Sent: Tuesday, May 4, 2021 2:48 PM

To:

Subject: RE: CUPA and Highway 70 Undergrounding

Hihappy to be working with you again!

What kind of information are you looking for? Here is where the project stands today:

- 1. Project scope is completed, all scoping documents for all three phases can be found in PM 35217268 In SAP Docs.
- 2. Base-map surveying is planned on being completed this Friday, 5/7/21
- 3. Once Base-map is reviewed and accepted by 'contract estimating' we will hold a field walk to land boxes/transformers along Cal trans R/W with Hwy 70.....it is at this point (probably in a week or two) that I would appreciate to have someone from Caltrans assist us in this effort. Do you know if the CUPA process will ultimately result in providing someone to assist in this effort?

Additionally, how much time should I add to the schedule for this CUPA process? Do we need it to be completed before we start engineering/estimating?

Please advise,

Pacific Gas and
Electric Company

From:
Sent: Tuesday, May 4, 2021 2:40 PM

To: Cc: _______

Subject: RE: CUPA and Highway 70 Undergrounding

Thanks — Please send me and (cc'd) any info you have on this job and its status. We're going to have to go through a pretty lengthy process with Caltrans before we can move this project into construction.
Thank you,
Sent: Tuesday, May 4, 2021 2:21 PM To: Cc: Subject: RE: CUPA and Highway 70 Undergrounding
is the project manager.
Pacific Gas and Electric Company
From: Sent: Friday, April 30, 2021 8:56 AM To: Cc: Subject: RE: CUPA and Highway 70 Undergrounding
Will you please provide an order number and more information on this project or point me in the direction of who I may speak with to obtain more information? I've cc'd on this email who will be the Land Agent supporting this project. We are happy to assist in anyway we can and appreciate whatever information you can provide.
Thank you,
From Sent: Thursday, April 29, 2021 3:04 PM To: Cc:
Subject: RE: CUPA and Highway 70 Undergrounding

To All.

this is in the North Valley and team would be taking the lead and they will need a Land Agent to be assigned to make sure all the documents are processed, plus the once the CUPA is finalized, you will need Environmental to review the CUPA and law once again to make sure we are aligned. We have done only one CUPA and it took over a year to secure, due to all the other documents that they will require to be created and submitted for approval.

As for plans details, you can expect that the plans will be signed and stamped by a civil engineer, due to the trenching or boring that is taking place. Plans that show all details of the alignment and elevation of that proposed utility facility in relationship to the roadway and they we require that we plot all know utilities on the project plans as well.

Enclosed is the minimum information required, the plan set requirements pages 2 & 3 reference utility installations, plus read TR 0413, 402, 0416 on what is the "minimum they will require more", required as part of the submittal. Any questions reach out to me.

Thanks,

Who's your local Land Management contact? Click Here to find out!

From:

Sent: Monday, April 26, 2021 10:01 AM

lo: Cc:

Subject: FW: CUPA and Highway 70 Undergrounding

: As a follow up to the site visit you led, please see attached.

Not sure where the team is at on this, but wanted to share.

From:

Sent: Friday, April 23, 2021 3:24 PM

To: Cc:

Subject: CUPA and Highway 70 Undergrounding

*****CAUTION: This email was sent from an EXTERNAL source. Think before clicking links or opening attachments.****

Following up on our conversation earlier this week regarding PG&E's plans to underground 12 k.v. facilities to within the State's Highway 70 right of way within the canyon of Plumas County. I thank you again for the opportunity to attend.

We talked about "next steps", and from my opinion those should be the following:

- 1. Execute a Complex Utility Agreement (CUPA) with Caltrans
- 2. Submit conceptual plans
- 3. Request focused meeting with Caltrans and other stakeholders or permittees. In Plumas County and north, your two primary contacts to get things rolling would be the following two Deputy District Director's. They will then shepherd the right people into whatever you need.

Deputy District Director Program Project
 Management, District 2
 Acting Deputy District Director Maintenance & Traffic Ops (includes Permits), District 2
 attended the tour with me and both he and attended a debriefing I gave on the project.

A word of caution about the attached CUPA; it is currently under review and estimated to take another month to complete. Whether it would be more expedient to begin completing this draft, which would still be subject to possible changes or simply wait for our review to complete is up to you. We'll do what we can to expedite.

As your plans become final you'll still need to apply for an Encroachment Permit. I've attached a couple of sample permits that may be helpful to you. As always, feel free to reach out to me if you have additional questions. I'm always willing to help.