Site Visit Details: April 14 - 16, 2021


DRAFT

Wednesday, April 14

PG&E Participants:		
Agency Participants:		
FEP Participants:	_	

08:00-12:00 Enhanced Vegetation Management

- Location: 14152 French Town Rd, Oregon House, CA 95962 https://goo.gl/maps/jaDvg5f62uuQXL5C9
- Meet in Thousand Trails Campground boat ramp area at end of tap line.
- Comments: Enhanced Vegetation Management (EVM) Review active VM work on the Bangor 1101 circuit. Active work review to include:
 - Safety and technical tree mitigation with the local tree contractor
 - Planned EVM work, completed EVM work EVM Work Verification
 - Discuss challenges with customer and agency approval
- Contact Information



12:30–15:00 Post Wildfire Vegetation Mitigation

- Location: 5250 Olive Highway B, Oroville, CA https://goo.gl/maps/oUn8fSWEGjWf8hmm7
- o Meet in the Lakeside Market and Gas parking lot and proceed to job site
- o Comments: Review 2020 August Complex Wildfire mitigation.
 - Understand VM's emergency management response
 - Discuss short- and long-term challenges and work-related risks
 - Discuss opportunities to collaborate efforts with agencies and partners
- Contact Information



16:00 - 16:30 Daily Debrief Call

Confidential 1

Site Visit Details: April 14 - 16, 2021


DRAFT

Thursday, April 15

PG&E Participants:		
Agency Participants:		
FEP Participants:		


09:00 - 12:00 Distribution OH Inspection App w/ Contract Inspectors

- Location: 3772 Durham-Pentz Rd, Oroville, CA 95965 https://goo.gl/maps/LpsPr17Xkg8gvR7E6
- Meet in the Clear Creek Crossing Store parking lot
- Comments: Field observation of contract personnel performing 'real time' system inspections on PG&E distribution facilities in HFTD Tier 3 areas.
- Contact Information



13:00 - 16:00 Transmission OH Inspection

- Location: 945 Cottonwood Rd, Oroville, CA
 https://goo.gl/maps/qhK9BmJdUV9wjY7K6
- o Park in the fenced area outside the walls of Table Mountain substation
- Comments: Field observation of contract personnel performing "real time" system inspections on PG&E transmission facilities in HFTD Tier 3 areas.
- Contact Information



16:00 – 16:30 Daily Debrief Conference Call

Confidential 2

Site Visit Details: April 14 - 16, 2021

DRAFT

Friday, April 16

PG&E Participants:	
Agency Participants:	
FEP Participants:	

08:00 - 13:00 System Hardening

- Location: 2485 Notre Dame Blvd 750, Chico, CA 95928 https://goo.gl/maps/35kmFomzCpfqbNvY7
- o Meet at the parking lot for Starbucks Coffee
- Comments: There are 3 projects on the Bucks Creek circuit that cover 4 miles which have a relatively high-risk score in the updated risk model. These projects have agency dependencies with Railroad, CalTrans, Forest Service, CalFire and PG&E Hydro. These projects are also 90% underground which means construction will start in 2022. The projects are southeast of Paradise.

	Project	2019	2021	2021	2021
Circuit	/ Device	Risk	Risk	POI Rank	Consequence
		Rank	Rank		Rank
Bucks Creek		1,365	11	181	200
1101		**			

POI: Probability of ignition

Contact Information

Contact	Name	Cell#	Email
Program			
PSS			

13:00 – 13:30 Daily Debrief Conference Call

Confidential 3