From:	
To: CC: Sent: Subject: Attachments:	7/1/2021 9:53:41 AM RE (08W) - CWSP - WYANDOTTE PH 1.1    customer outreach LOOKING NELY AT THE NEW GUY STUB POSITION BASED ON THE ESTIMATORS COORDS.JPG; LOOKING NLY AT THE STAKED POSITIONS FOR THE NEW POLE LOCATIONS BASED ON THE ESTIMATORS COORDS.JPG; LOOKING WEST FROM STAKED NEW POLE POSITION.JPG

All,

Attached are photos of where the stakes landed based on the lat/longs provided – see stakes nearest the road with red & white flagging.


There were other stakes onsite nearby that seemed to conflict, they were further away from the road. Not sure who set those.

Thanks,

Pacific Gas & Electric Co. Land Survey – North Valley	
From Sent: Wednesday, June 23, 2021 9:40 AM	
To Cc:	
Subject: RE: (08W) - CWSP - WYANDOTTE PH 1.1    customer outreach	
Thank you for the help!	
<u>Field Engineer – C</u> hico/Paradise	
From	
Sent: Wednesday, June 23, 2021 9:39 AM To:	
Cc Subject: RE: (08W) - CWSP - WYANDOTTE PH 1.1    customer outreach	
Yes, that will work. We should be able to have someone run by next week.	
Thanks,	
Pacific Gas & Electric Co. Land Survey – North Valley	

То	June 23. 2021 7:37 AM	
Cc <del>:</del> Subject: RE	(08W) - CWSP - WYANDOTT	TE PH 1.1    customer outreach
Thank you for the in	formation	
will this be suffi	cient for the staking?	
Thank you, Field Engineer – Ch	ico/Paradise	
From: Sent: Wednesday, J To Cc: Subject: RE	June 23, 2021 7:34 AM (08W) - CWSP - WYANDOTT	TE PH 1.1    customer outreach
Approximate locatio	n coordinates:	
The design did not i	nclude the replacement of the join	nt pole show in your picture.
Let me know if you	need anything else on this.	
Thanks,		
To: Cc:	June 23. 2021 7:19 AM	
Subject: FW: Hey	(08W) - CWSP - WYANDOT	TEPH 1.1    customer outreach
Please see	mail below.	
Would it be possible	e to provide the coordinates for loc	cations 29 & 30 so that can stake them?
There is a phone po	ble near location 29. Was the plan	to replace that with a joint pole?

Please let me know if you need anymore information.



Thank you for the help!

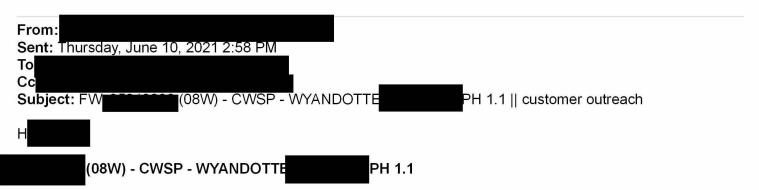
Field Engineer – Chico/Paradise
From Sent: Friday, June 11, 2021 12:51 PM To: Cc Subject: RE (08W) - CWSP - WYANDOTTE PH 1.1    customer outreach
He

We did staked locations 25-28, we were able to pull a tape 14', the offset distance from the existing poles.

Locations 29 & 30 appear to be new angle locations we wouldn't be able to stake these without more info, coordinates, etc. Approximate distances provided by estimating drawing are not enough.

Thanks,





Could you verify the locations 25-28 staked? And please schedule when your team plans to stake locations 29 & 30.

Thank you,

Project Manager			
From			
Sent: Thursday, June 10, 202	1 14:00		
To Subject: RE (08W	) - CWSP - WYANDOTTE	PH 1.1    customer outrea	ch

I went to look at locations 25-28. I was not able to access the property, but I did see a stake at location 25 before it dropped off the hill. That being said locations 25-28 might be staked.

I will still need locations 29 & 30 staked.

Thank you,

Field Engineer - Chico/Paradise From: Sept: Thursday, June 10, 2021 11.11 AM To: Subject: Re (08W) - CWSP - WYANDOTTE PH 1.1 || customer outreach Sorry, I also need locations 29 and 30 staked as well. Thank you, GC Line - Chico/Paradise From: Sent: Thursday, June 10, 2021 9:33:30 AM To: Subject: RE (08W) - CWSP - WYANDOTTE PH 1.1 || customer outreach Thanks for clarifying I will get this request out to as soon as I can.

## PGE-DIXIE-NDCAL-000008043

Project Manage	
From: Sent: Thursday, .	June 10, 2021 09:12
To: Cc Subject: RE	(08W) - CWSP - WYANDOTTE PH 1.1    customer outreach
Good Morning	
Can you please h	nave locations 25-28 staked?
Please see attacl	ned map. I need the section that we are moving 14' to be staked.
Please call me if	you need anything.
Thank you for the	help!
Field Engineer –	
To: Cc:	upe 7 2021 8:44 AM
Subject	08W) - CWSP - WYANDOTTE PH 1.1    customer outreach
	nderstood the comments from the BC meeting, and I thought 1.2 would be brought in and nob in 2021 with 1.1. If not, are there any tasks on my end that I need to complete?
do l nee	d to fill out a customer notification form with you before VEG and GC mob?
Thank you,	
Project Manage	
From: Sent: Monday Ju To Cc:	une 7 2021 08·11
Sent: Monday Ju To Cc:	upe 7_2021.08·11 ject updates - customer outreach

Н

I took a rotation as a 'F	PM <u>Supe</u> rvis <u>or'</u>	for the next year.
Regardless, per Veg fo	olks and	veg sho
per CLICK in SAP.		

ar... has assumed ownership of all of my projects. hould start 6/15. GC is scheduled to start 6/30/21 as well

Respectfully,

Project Manager Supervisor
Mobile:
Email
Pacific Gas and
Electric Company

From:
Sent: Thursday, June 3, 2021 9:04 AM
То:
Subject: RE: Project updates - customer outreach

Hi

Any updates here on start date for Wyandotte 1109?

Thanks

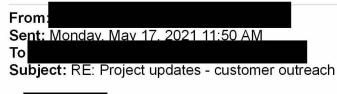
Electric Outreach Specialist
Local Customer Experience, North Valley & Humboldt Divisions
Pacific Gas and Electric Company
Phone
Cell:
emai
From:
Sent: Monday, May 17, 2021 1:28 PM
То:
Subject: RE: Project updates - customer outreach

Thanks for the update. I will hold off for now. Let me know when you have a more firm date. I will check back in as well.

Thank you

Electric Outreach Specialist

Local Customer Experience, North Valley & Humboldt Divisions Pacific Gas and Electric Company Phone Cell: email





The 5/27 date is being driven by the expected release date of the ERTC...which to my knowledge is still on track. Regardless, the date is still very aggressive so I would hold off on sending letters until I have a contractor onboard for the work.

Respectfully,

From: Sent: Monday, May 17, 2021 11:15 AM To: Subject: RE: Project updates - customer outread	ch
Hi	

Are we still on track for Wyandotte 1109? Just want to double check before I mail letters.

Thank you!

Electric Outreach Specialist
Local Customer Experience, North Valley & Humboldt Divisions
Pacific <u>Gas and Electric Co</u> mpany
Pho <u>ne:</u>
Cell
From:
Sent: Thursday, April 29, 2021 2:01 PM
То:
Cc
Subject: RE: Project updates - customer outreach

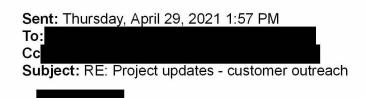
Okay, before I actually send out any customer notifications I will check back with you to double check.

And yes, Redding area would be me as well. I cover the whole North valley area. Adoni, please reach out if you need anything from me. I have not seen any Oregon Trail system hardening come across in my project tracker, but I don't always get them in the early stages. Keep me updated and happy to help.

Thanks

Electric Outreach Specialist Local Customer Experience, North Valley & Humboldt Divisions Pacific Gas and Electric Company Phone Cell email

PGE-DIXIE-NDCAL-000008046



Its all OH in place....and that date is pretty aggressive but still possible.

On another note....do you cover the Oregon Trail circuit? and is wondering who his LCE will be? Cc'd on this email is the PM on those projects

Please advise,

Hi

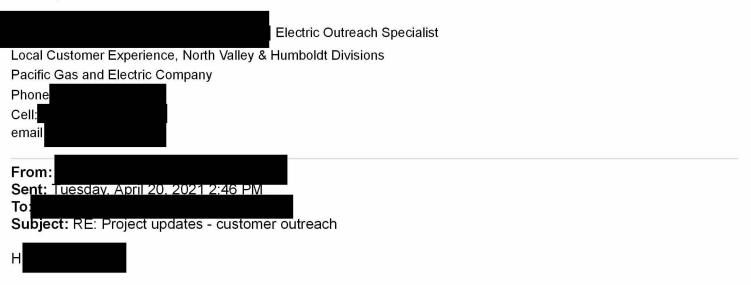


From:	
Sent: Thursday, April 29, 2021 9:59 AM	
Го:	
Subject: RE: Project updates - customer outrea	ch

## Hi

Just wanted to double check on the start date for the Wyandotte job below. Are you still looking at 5/27? Just want to make sure I get out customer communications. Any customer concerns from the project team at this point? This particular phase is all overhead correct?

Thank you



Of the projects in your list below these are the only ones I feel that we can build this year....2021:

Order	Job Owner Name	Project Reporting Year	Order Description	SAP Status
		2021 2021 2021 2021 2021 2021	CWSP - EL DORADO 2101 - 19752 - PH 4.1 CWSP - KESWICK 1101 LR 1586 PH 1.2 CWSP - WYANDOTTE PH 1.1 CWSP - KESWICK 1101 LR 1586 PH 1.5 CWSP - KESWICK 1101 LR 1586 PH 1.6	PEND ESTS PEND ESTS ADER

The 'Ready to Break Ground' dates are a loose goal that I will tighten up or push out as I clear 'dependencies'. PManual is near tribal property and may need your assistance sooner than any of the others....see attached email.

The balance of the projects in your list have been moved to 2022 since the scope is moving the OH system UG, regardless, as you can see in the attached email we are getting the public's attention when have marks placed in the streets showing any existing utilities...this is part of our 'base-map' process or surveying that we are doing in preparation for the placement of our new trench and other appurtenances....boxes, transformers...etc.

Feel free to call me any time to discuss in more detail.

Respectfully,



From: Sent: Wednesday, April 14, 2021 2:34 PM To Subject: Project updates - customer outreach


## Hi

I have only worked with you while backfilling for **the second sec** 

And of course, if anything on the customer side comes up for these, do not hesitate to reach out. If you have any calls for these please include me.

Thank you!

CWSP - KESWICK 1101 LR 1586 PH 1.1 PSPS - BANGOR 1101 CB - MICROGRID PSPS - WYANDOTTE 1109 - MOORETOWN RANCHE CWSP - BUCKS CREEK 1101 CB PH 2 CWSP - BUCKS CREEK 1101 CB PH 3



CWSP - KESWICK 1101 LR 1586 PH 1.2 CWSP - KESWICK 1101 LR 1586 PH 1.3 CWSP - KESWICK 1101 LR 1586 PH 1.4 CWSP - KESWICK 1101 LR 1586 PH 1.5 CWSP - KESWICK 1101 LR 1586 PH 1.6 CWSP - WYANDOTTE



## Electric Outreach Specialist

Local Customer Experience, North Valley & Humboldt Divisions

Pacific Gas and Electric Company

Phone		
Cell:		
email		