From:
To:

 Sent:
 2/23/2021 12:57:21 PM

 Subject:
 FW: O8W-PM

- Bucks Creek 1101 Phase 1,2&3 - Pre-Engineering Meeting


Hi

You are listed as a contact in the scoping documents as someone that could work with the RR to determine the use of an existing transformer...can you provide me with your contact at the

Please advise,



<u>Pacific Gas and</u> <u>Electric Company</u>



Subject: O8W-PM - Bucks Creek 1101 Phase 1,2&3 - Pre-Engineering Meeting

AII,

Good meeting yesterday...I feel its best to get everything 'on the table' as soon as possible in the 'life cycle' of any project, here is that attempt.

I will set up a virtual 'follow up' meeting next week to discuss who is taking what action items below.....first I need confirmation that we can even change scope, and what the process looks like.

Here are my notes/action items:

PM (Phase 1)

- 1. We learned the following:
 - a. Sub-Station (per Foreman is undergoing its own project under PM which is in UNSC status, and the following locations have 'overlap' scope:
 - i. Location 1, pole is being replaced under Sub PM
 - ii. Location3, pole is being replaced under Sub PM
 - iii. It appears that PM will be completed before our 08W project begins, so it is imperative that we work to have their scope match our needs...ASAP. I will take this action with the help of an analysis and to supply the details.
- 2. Location 2 has a bank of three transformers not indicated in any of our scoping documents....do we really need to replace this steel pole?



- 3. 'Underground' scope between locations 102 and 101 doesn't make sense when the following are considered:
 - a. How does this scope reduce risk?
 - b. Is 'undergrounding this small section 'constructible' when you consider the following:
 - i. Stairway, creek crossing, and proximity to sub-station
 - c. See picture



- 3. All parties had the same burning question regarding the 'river crossing';
 - a. Why couldn't we move Location 4 to the east side of CA-70 and remove Locations 5, 6, 7, and 8 of the OH-Hardening scope? This would require in increase in OH-UG scope on PM of about the same distance of OH-Hardening scope begin removed from PM
 - b. Here is the basic idea in RED.....the dashed line is proposing UG:

PM (Phase 2)


- 1. Preliminary Drawing was not provided
- 2. Trench Location:
 - a. We determined that landing the trench ~2' into the lane from the ETW (fog-line) was probably the best consistent location of which it would be ideal if the 7-boxes could be landed in the 'travel lane'. This will need to be discussed with before moving forward with the
 - b. Any proposed poles to be placed within 52' from ETW if absolutely needed will need 'gaurdrail' protection to assist with DSDD exception requests.
- 3. Rock Creek Bridge Crossing
 - a. Scope is not clear for this crossing since it leads us to a 'what-if' scenario of, if doesn't allow the conduits to be attached to the existing bridge we should span the river OH. This will to first determine 'if' we can attach to their bridge before need to be discussed with scope is locked.

PM(Phase 3)


located in picture below also has a weather station on pole and scope for

replacing this Tx is another 'what if' scenario of:

- a. Does the need the service?
- b. If they do can we serve via a crossing at the Cresta Dam.
- c. If Cresta Dam doesn't work should we cross the river a different location?
- d. What do we do about the weather station?



- e. Here is pic:
- 2. Termination of UG scope at Cresta Dam is not clear for the following reasons:
 - a. Not constructible to 'trench' to....see pic:



- i. We were not able to see the panel at the Cresta Dam to determin loading needs.
- ii. It also apears that this transformer feeds a Pedistal for lights in the tunnels.
- b. The question is:
 - i. First, do we need the river crossing a the outflow of the dam if we are going to cross the river a different location to feed the Tx?
 - 1. If we don't need the river crossing could we install a pad-mount Tx and trench in a service through the tunnel ~100LF to the pedistal and then feed the



<u>Pacific Gas and</u> <u>Electric Company</u>